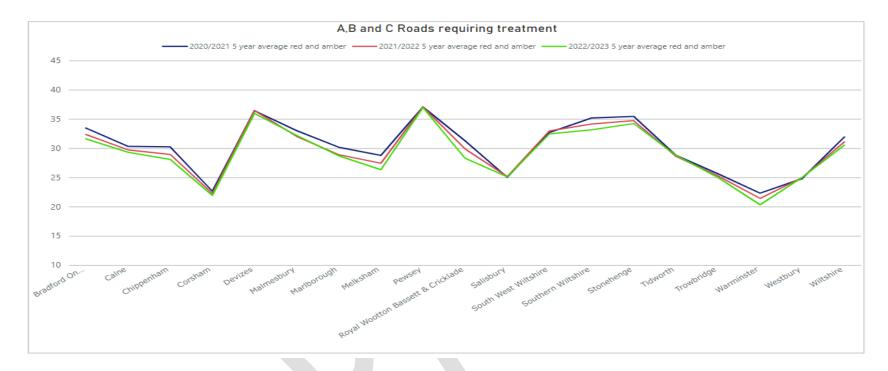
Wiltshire Highways Maintenance Programme 2023/24 – 2029/30

South West Wilts Area Board First rev

Wiltshire Council

CURRENT CONDITION BY AREA BOARD

TOTAL % OF THE ADOPTED NETWORK REQUIRING MAINTENANCE



A 5 year average is used to monitor the condition of the network due to the surveying regime of undertaking a 50% network length

The graphs show that even with a deteriorating network the targeted maintenance schemes are generally improving the overall condition of the roads within Wiltshire, a rolling 5 year programme and funding process is designed to allocate resources to those areas with a higher percentage of poor roads based on their network length. The target is for all area boards to be at the same low level of around 20% of the network requiring some form of maintenance

The current hyperinflation situation following the war in Ukraine has seen unprecedented increases of greater than 20% in the cost of Highways Major Maintenance works over the last year leading to a reduction in the amount of surfacing and surface dressing works that we have been able to undertake. It is anticipated that costs will continue to rise over the next year at least, with no corresponding increase in investment, indeed indications are that a reduction in Central Government funding to Local Highway Authorities may be forthcoming. Wiltshire Highways will continue to work to obtain the best value for money and maintain the highway network under these challenging conditions. The following pages detail the schemes that have been considered in the forward plan in priority order for each treatment type.

SURFACING AND CARRIAGEWAY REPAIRS

ID	Road Number	Lifecycle Number	General Description	Extents	Treatment
1005864	C306	SWWI_19_0006	WISE LANE EAST KNOYLE PHASE 2 & 3	30 MPH EAST KNOYLE NORTHWEST TO C305/C306 XRDS	SURFACING
976863	C326	SWWI_22_0003	BACK LANE BOWERCHALKE	C326/C326 WEST ROOKHAY FARM TO C326 MEAD END	CARRIAGEWAY REPAIRS
979305	C25	SWWI_22_0011	HINDON LANE TISBURY	C25 BRCKFORD CLOSE TO 30MPH TISBURY	CARRIAGEWAY REPAIRS
1006636	C43	SWWI_FF_2201	C25 XRDS (BECKFORD ARMS) TO UC FONTHILL PARK	C25 XRDS (BECKFORD ARMS) TO UC FONTHILL PARK	SURFACING
976158	A30	SWWI_20_0001	SHAFTESBURY ROAD WILTON	SOUTH BURCOMBE TO WATER DITCHAMPTON	SURFACING
979175	UC931601	SWWI_21_0002	TOLLARD PARK, TOLLARD ROYAL	UC JUNC TOLLARD GREEN - 30 MPH TOLLARD ROYAL	SURFACING
979052	UC783101	SWWI_21_0008	BELL'S LANE, ZEALS	40 MPH LIMIT NORTH TO BONHAM LANE (ZEALS)	SURFACING
979212	UC952602	SWWI_23_0006	BLIND LANE ANSTY (C25 - 30 MPH LIMIT)	BLIND LANE ANSTY (C25 - 30 MPH LIMIT)	SURFACING
977008	B3092	SWWI_24_0001	B3089 MAPPERTON HILL/GILLINGHAM ROAD	B3089 MAPPERTON HILL/GILLINGHAM ROAD	SURFACING
976973	C10	SWWI_24_0006	TOWNS END WYLYE	A303 SLIP ROAD EAST TO 30 MPH LIMIT WYLYE	SURFACING
977062	C297	SWWI_24_0005	QUIDHAM STREET KNOWL	C304 PIMPERLEAZE ROAD NORTHEAST TO C305 PARK CORNE	SURFACING
979749	C310	SWWI_24_0007	CALLE HILL SEMLEY	C311 AT CASTLE RINGS (FORT) TO JUNCTION C62 SEMLEY	SURFACING

ID	Road Number	Lifecycle Number	General Description	Extents	Treatment
977073	C326	SWWI_24_0002	QUIDHAM STREET BOWERCHALKE	C65 SHEPPARDS CROFT NORTH TO C326/C326 T JUNC	SURFACING
979307	UC773103	SWWI_25_0009	ZEALS RISE	ZEALS RISE	SURFACING
979215	c10	SWWI_26_0002	WATER DITCHAMPTON AND WISHFORD ROAD	WATER DITCHAMPTON AND WISHFORD ROAD	SURFACING
979216	UC902402	SWWI_26_0005	WATERY LANE, DONHEAD ST MARY	UC LITTLE WINCOMBE TO C61 PARK GATE COTTAGE	CARRIAGEWAY REPAIRS
979225	C57	SALI_26_0003	THE AVENUE WILTON	JUNC KINGSWAY NORTHEAST TO JUNCTION A360 (THE AVEN	SURFACING
977286	UC862501	SWWI_FF_2201	HART HILL FARM STUD LANE	A350 TO UC T JUNCTION SE OF EDE LAKE FARM	CARRIAGEWAY REPAIRS
977259	UC823102	SWWI_26_0008	LIMPERS HILL (MERE) SE TO CAUSEWAY FARM	LIMPERS HILL (MERE) SE TO CAUSEWAY FARM	SURFACING

SURFACE DRESSING

ID	Road Number	Lifecycle Number	General Description	Extents	Treatment
977063	C308	SWWI_23_0001	CRATE LANE STREET LANE LOOP	PITTS LANE - 1ST ENT CHURCH FARM	SURFACE TREATMENT
977056	C277	SWWI_23_0002	C277 - C64 (THE HANGING) TO 30 MPH TEFFONT MAGNA	C64 (THE HANGING) TO 30 MPH TEFFONT MAGNA	SURFACE TREATMENT
977240	UC743401	SWWI_23_0007	GASPER STREET STOURTON	UC AT BLACKSLOUGH TO ENTRANCE HEATH HILL FARM	SURFACE TREATMENT
979211	C25	SWWI_23_0004	HINDON TO BECKFORD CROSSROADS	30 MPH LIMIT HINDON TO UC FONTHILL PARK	SURFACE TREATMENT
979040	A30	SWWI_25_0001	A30 - SALISBURY RD (C/LINE TO 40MPH)	SALISBURY RD (C/LINE TO 40MPH)	SURFACE TREATMENT
977057	C279	SWWI_22_0004	C279 - COKERS LANE NORTH TO C41 HIGHLANDS	COKERS LANE NORTH TO C41 HIGHLANDS	SURFACE TREATMENT

ID	Road Number	Lifecycle Number	General Description	Extents	Treatment
977331	UC973002	SWWI_21_0006	C24 LOWER CHICKSGROVE - LAGPOND LANE	C24 LOWER CHICKSGROVE - LAGPOND LANE	SURFACE TREATMENT
977305	UC902601	SWWI_25_0007	C299 BROAD OAK FARM LANE	C299 EAST OF BROAD OAK TO C300	SURFACE TREATMENT
976755	C12	SWWI_25_0008	C12 EBBESBOURNE WAKE TO END FIFIELD BAVANT	C326 STOWFORD BIRDGE TO C64 FIFIELD BAVANT	SURFACE TREATMENT
976561	B3089	SWWI_23_0003	B3089 - STAGGER CROSS TO BARFORD ST MARTIN	A350 TWO MILE DOWN TO 30 MPH HINDON	SURFACE TREATMENT
976154	A30	SWWI_25_0010	A30 - WILTON ROAD	30MPH TO 30MPH (BARFORD ST MARTIN)	SURFACE TREATMENT
977035	C25	SWWI_26_0001	JOBBERS LANE TISBURY	C61 TO C318 TISBURY ROW	SURFACE TREATMENT
977298	UC892502	SWWI_26_0003	ROAD TO THE HAVEN / ROOSTERS SE OF BARKERS HILL DONHEAD	C62 GUTCH COMMON - UC XRD S BARKERS HILL TO UC XRD	SURFACE TREATMENT
977299	UC892503	SWWI_26_0004	GUTCH COMMON - C299 BROAD OAK FARM	UC GUTCH COMMON - C299 BROAD OAK FARM	SURFACE TREATMENT
977308	UC912701	SWWI_26_0011	C298 BRATCH FARM TO C43 PYTHOUSE FARM	C298 BRATCH FARM TO C43 PYTHOUSE FARM	SURFACE TREATMENT
976575	B3089	SWWI_26_0007	B3089 - 40 MPH DINTON TO BARFORD ST MARTIN	40 MPH DINTON TO UC BAVERSTOCK LANE	SURFACE TREATMENT
976145	A30	SWWI_26_0006	A30 - SUTTON HILL (BUXBURY FARM) TO BARFORD HEATH	SUTTON HILL (BUXBURY FARM) TO C64 (SCOTLAND BLDS)	SURFACE TREATMENT
979054	UC992802	SWWI_24_0004	GLASS'S LANE, SUTTON MANDEVILLE	RECTORY ROAD SOUTH ALONG GLASS'S LANE TO A30 (FOVANT)	SURFACE TREATMENT
979082	C317	SWWI_24_0003	C317 - LAGPOND LANE NORTH TO RECTORY ROAD	LAGPOND LANE NORTH TO RECTORY ROAD	SURFACE TREATMENT

Note where roads are being surface dressed they will be pre patched in the previous year

MICRO ASPHALT

ID	Road Number	Lifecycle Number	General Description	Extents	Treatment
979045	UC942906	SWWI_21_0010	CHURCHILL ESTATE/DUNWIRTH RISE, TISBURY	CHURCHILL EST (WEAVELAND RD - VICARAGE RD) TISBURY	MICRO ASPHALT

SPECIALIST CONTRACTOR

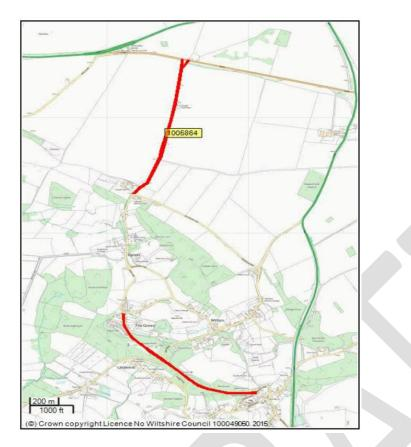
ID	Road Number	Lifecycle Number	General Description	Extents	Treatment
1005873	UC942908	SWWI_22_0011	TEMPERANCE ROW AND THE QUARRY TISBURY	C25 HINDON LANE TO WEAVELAND ROAD (TISBURY)	SPECIALIST CONTRACTOR
979055	UC823201	SWWI_21_0009	UC OFF BURTON LANE, MERE	EAST OFF C303 SOUTH OF HONEYDEW COTTAGE MERE	SPECIALIST CONTRACTOR
977279	UC852801	SWWI_25_0003	PITTS LANE (EAST OFF C308) SEDGEHILL	PITTS LANE (EAST OFF C308) SEDGEHILL	SPECIALIST CONTRACTOR
977290	UC872901	SWWI_26_0009	FRIARS HAYES LANE (C307 WEST TO FRIARS HAYES FARM)	FRIARS HAYES LANE (C307 WEST TO FRIARS HAYES FARM)	SPECIALIST CONTRACTOR
979217	C307	SWWI_26_0010	C307 - 30 MPH LIMIT EAST KNOYLE TO C305 UNDERHILL	30 MPH LIMIT EAST KNOYLE TO C305 UNDERHILL	SPECIALIST CONTRACTOR
977153	UC003802	swwi_	ENTRANCE THE DOWER HOUSE EAST AND SOUTH TO A36	A36/UC EAST END FISHERTON DE LA MERE TO UC JCT FISHERTON DE LA MERE	SPECIALIST CONTRACTOR

UNDER REVIEW

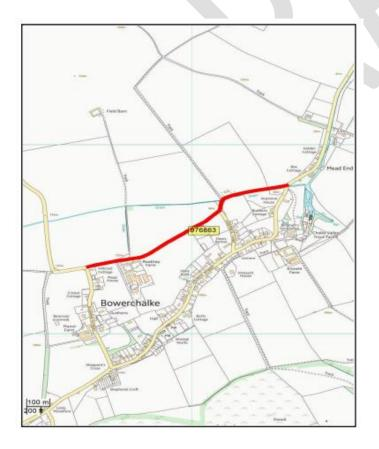
ID	Road Number	Lifecycle Number	General Description	Extents	Treatment
979213	A30	SWWI_23_0005	MINSTER STREET A30 - NORTH ST TO WILTON RBT.	NORTH ST TO WILTON RBT.	UNDER REVIEW
976573	B3089	SWWI_FF_2203	B3089 - C24 TO 40 MPH DINTON	C24 TO 40 MPH DINTON	UNDER REVIEW
977241	UC773102	SWWI_FF_2204	PORTNELLS LANE TO UC AT EDEN GROVE	PORTNELLS LANE TO UC AT EDEN GROVE	UNDER REVIEW
977255	UC813002	SWWI_FF_2205	WOODLANDS ROAD TO HORSINGTON LANE (MERE) TO HORSINGTON LANE TO C59 (MERE)	WOODLANDS ROAD TO HORSINGTON LANE (MERE) TO HORSIN	UNDER REVIEW
1006580	C320	SWWI_FF_2202	SALISBURY RACECOURSE ROAD	UC ROMAN ROAD NORTH TO C/L OLD SHAFTESBURY DROVE	UNDER REVIEW

SURFACING AND CARRIAGEWAY REPAIRS

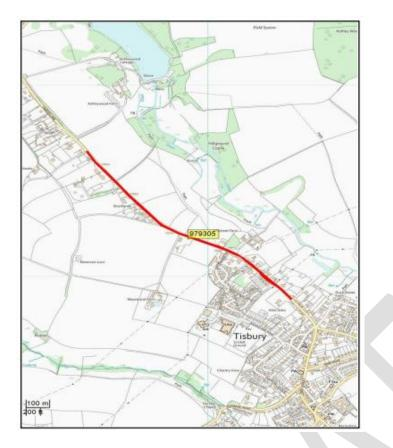
WISE LANE, EAST KNOYLE FULL LENGTH PHASE 2 OR 3



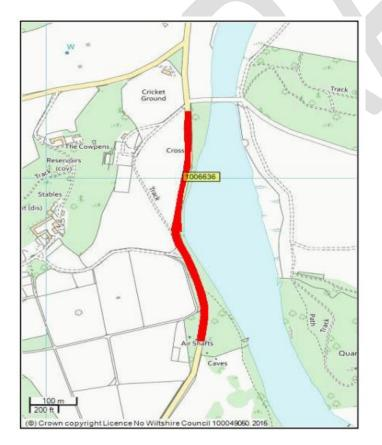
BACK LANE BOWERCHALKE (CARRIAGEWAY REPAIRS) CARRIAGEWAY REPAIRS



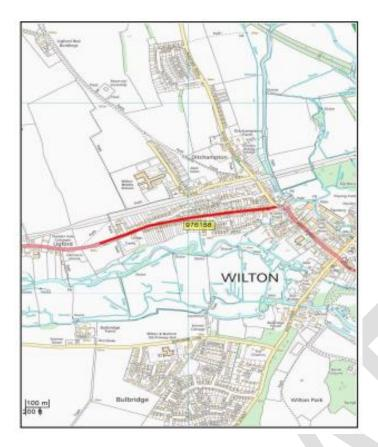
HINDON LANE CARRIAGEWAY REPAIRS



C25 XRDS (BECKFORD ARMS) TO UC FONTHILL PARK -SURFACING - To be phased



SHAFTESBURY ROAD, WILTON SURFACING



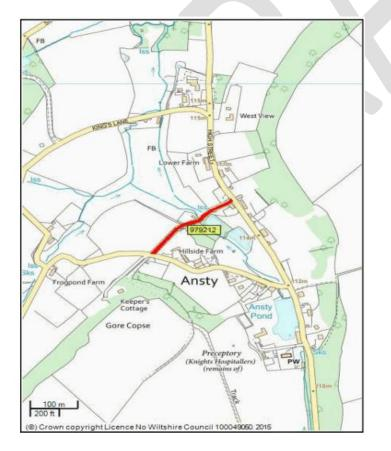
TOLLARD PARK SURFACING



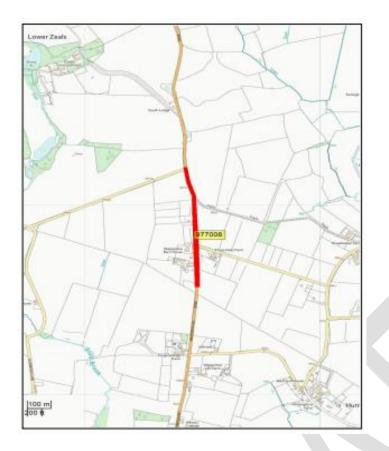
BELLS LANE, ZEALS SURFACING



BLIND LANE ANSTY – SURFACING



B3089 MAPPERTON HILL / GILLINGHAM ROAD SURFACING



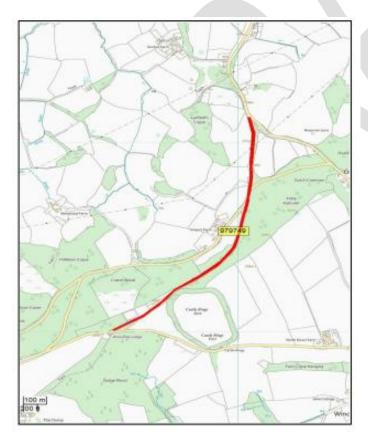
TOWNS END WYLYE SURFACING





QUIDHAM STREET KNOWL HOVIS BAKERY SURFACING

CALLE HILL SEMLEY SURFACING

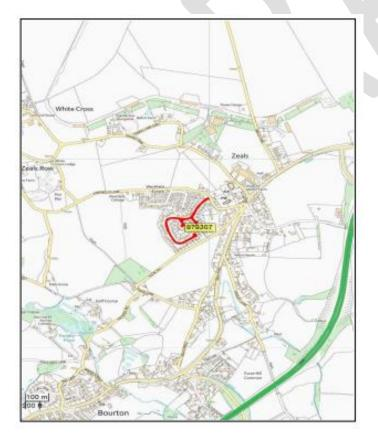


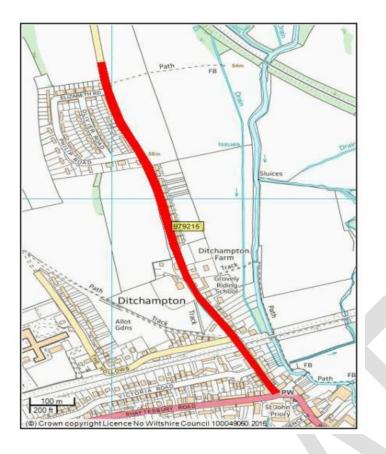


QUIDHAM STREET BOWERCHALKE – SURFACING

ZEALS RISE SU

SURFACING

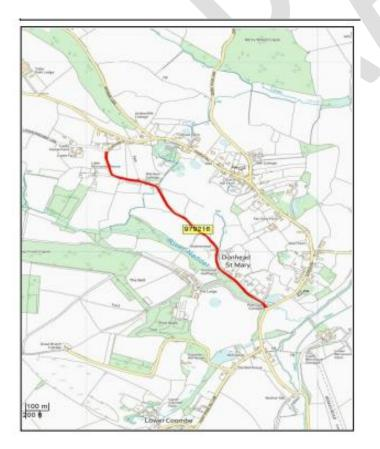




WATER DITCHAMPTON AND WISHFORD ROAD SURFACING

WATERY LANE DONHEAD ST MARY

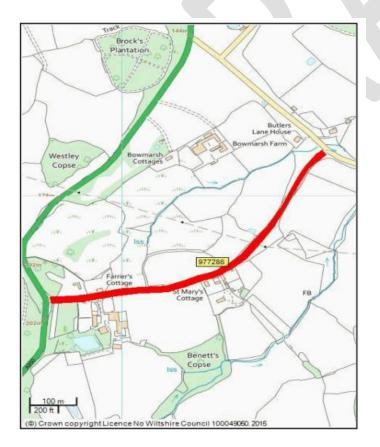
CARRIAGEWAY REPAIRS



THE AVENUE WILTON – SURFACING



HART HILL FARM STUD LANE - CARRIAGEWAY REPAIRS



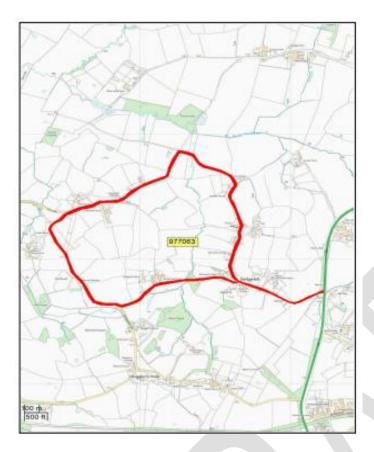


LIMPERS HILL (MERE) SE TO CAUSEWAY FARM SURFACING

SURFACE DRESSING

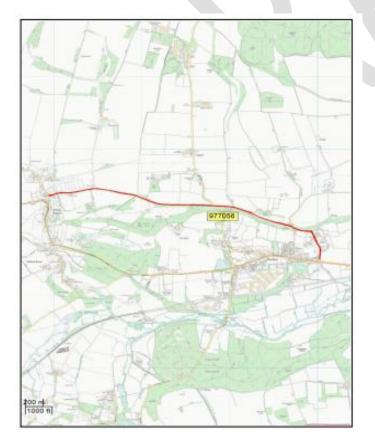
CRATE LANE STREET LANE LOOP

SURFACE TREATMENT

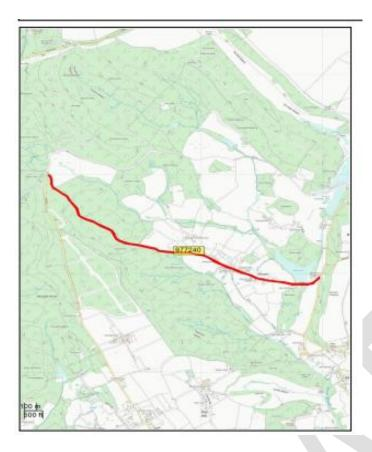


C277 TEFFONT MAGNA TO DINTON

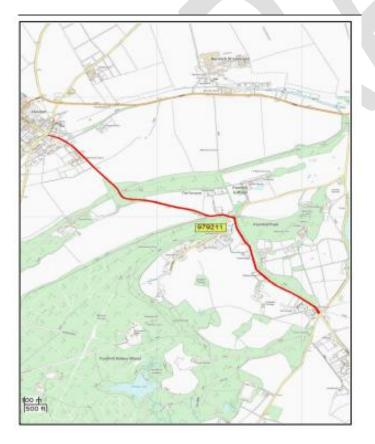
SURFACE TREATMENT



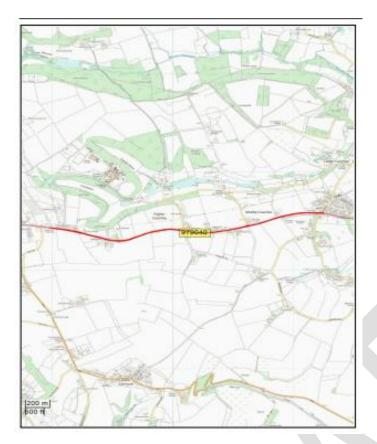
GASPER STREET STOURTON SURFACE DRESSING



HINDON TO BECKFORD CROSS ROADS SURFACE DRESSING

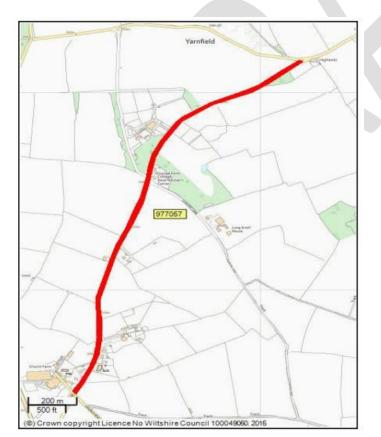






A30 COUNTY BOUNDARY TO LUDWELL SURFACE DRESSING

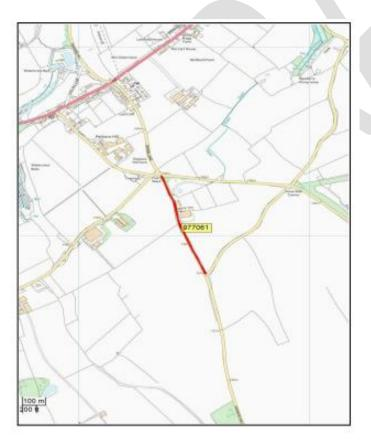
COKERS LANE NORTH TO C41 HIGHLANDS - SURFACE DRESSING





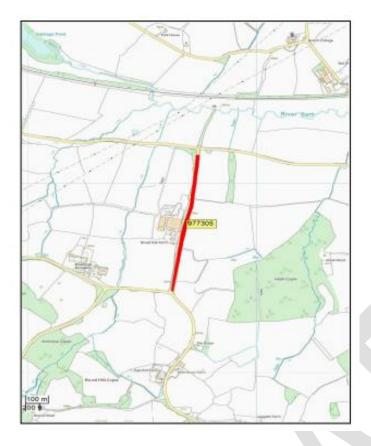
C24 LOWER CHICKSGROVE - LAGPOND LANE - SURFACE DRESSING

C295 STARROCK STUD ROAD SURFACE DRESSING



BROAD OAK FARM LANE

SURFACE DRESSING



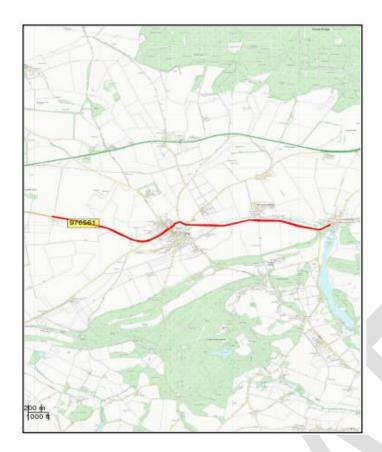
C12 EBBESBOURNE WAKE TO END FIFIELD BAVANT

SURFACE DRESSING

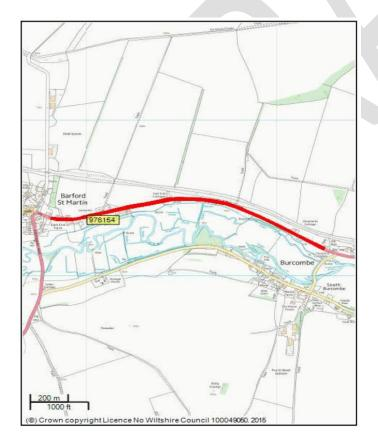


B3089 STAGGER CROSS TO BARFORD ST MARTIN

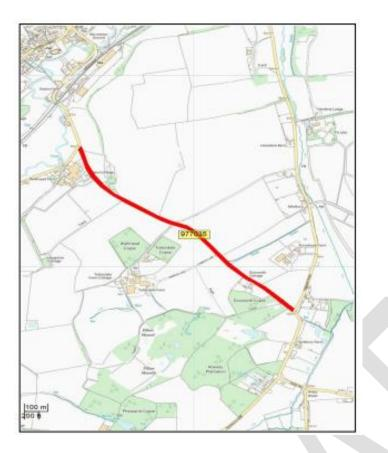
SURFACE TREATMENT



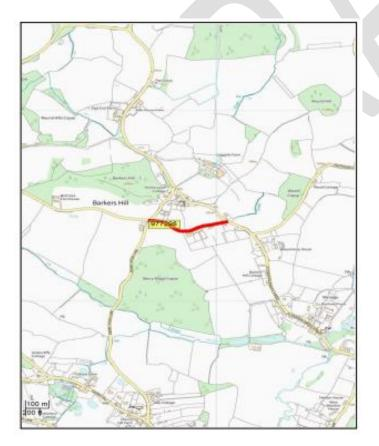
A30 WILTON ROAD SURFACE DRESSING



JOBBERS LANE TISBURY SURFACE TREATMENT



ROAD TO THE HAVEN / ROOSTERS SE OF BARKERS HILL DONHEAD SURFACE DRESSING



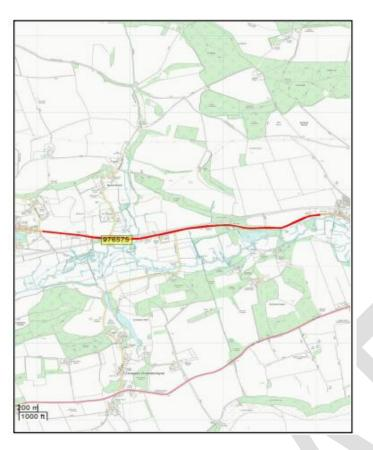


GUTCH COMMON - C299 BROAD OAK FARM SURFACE DRESSING

LINK LANE C298 BRATCH FARM TO C43 PYTHOUSE FARM

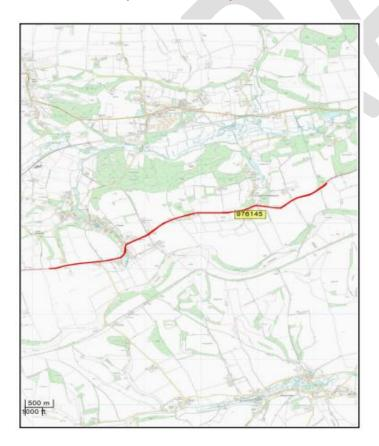






B3089 DINTON TO BARFORD ST MARTIN SURFACE DRESSING

A30 SUTTON HILL (BUXBURY FARM) TO BARFORD HEATH SURFACE DRESSING



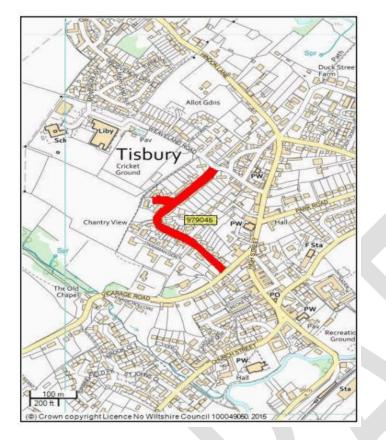
GLASS'S LANE SURFACE DRESSING



LAGPOND LANE NORTH TO RECTORY ROAD - SURFACE DRESSING



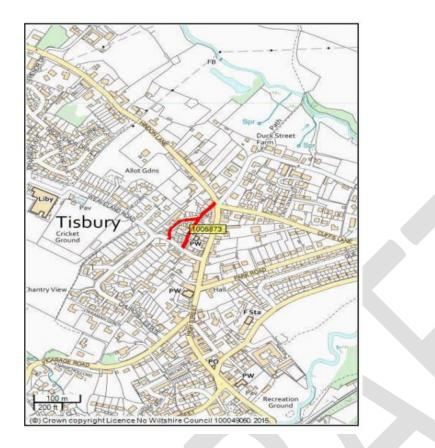
MICRO ASPHALT



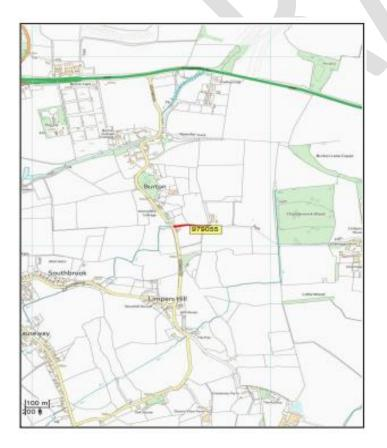
CHURCHILL EST (WEAVELAND RD - VICARAGE RD) TISBURY MICRO ASPHALT

SPECIALIST CONTRACTOR

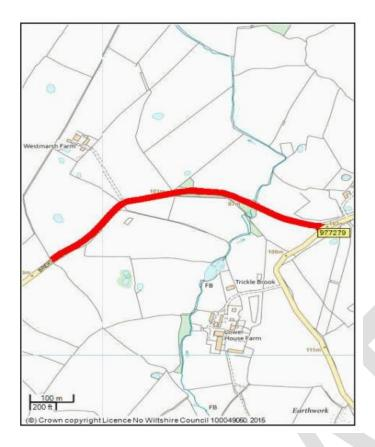
Temperance Row and The Quarry Tisbury



U/C OFF BURTON LANE MERE



PITTS LANE (EAST OFF C308) SEDGEHILL



FRIARS HAYES LANE(S OF EAST KNOYLE)

RECYCLE



UNDERHILL RECYCLE

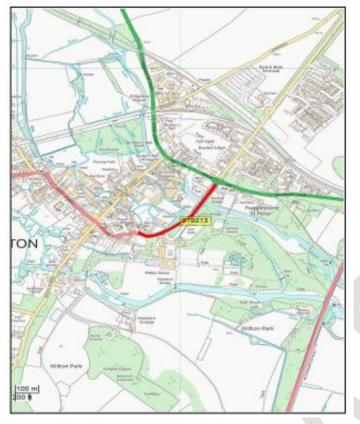


ENTRANCE THE DOWER HOUSE EAST AND SOUTH TO A36



UNDER REVIEW

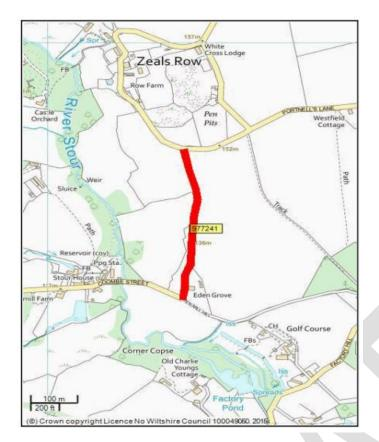
A30 MINSTER STREET WILTON



C24 TO 40 MPH DINTON



PORTNELLS LANE TO UC AT EDEN GROVE



WOODLANDS ROAD TO HORSINGTON LANE (MERE)



SALISBURY RACECOURSE ROAD

